

UTAH DEPARTMENT OF PUBLIC SAFETY DIVISION OF EMERGENCY MANAGEMENT



What's Inside

- 2 Director's Message
- 3 Staff
- 4 Financial Report
- 5 About Us
- 6 State Emergency Response Team
- 7-9 Highlights
- 10 Year in Review
- 11-12 Year in Review Infographic
- 13-14 Utah Disaster History
- 15-21 Regions
- 22 Partners

Director's Message

Mother Nature may have been a little kinder to Utah in 2016 than in 2015. We did have three tornadoes, various wildfires, and flooding, thankfully, we did not have the devastating number of fatalities we saw the previous year. While we did have a fire that qualified for federal assistance and major flooding in Carbon County, we had no new major disaster declarations.

We did not however, let this reprieve put us on our heels.

We, at the Division of Emergency Management, use these years as our building, training, and mitigating years. We strove to learn lessons from disasters outside of Utah and took time to educate elected officials and key staff members about emergency management.

2016 also held some very important findings. For instance, a report from the Utah Geological Survey and other scientific partners concluded that Utah has a 57% chance of having a magnitude 6 or greater earthquake within the next 50 years. This information, along with all new findings, are extremely useful in our constant preparation and planning.

While the effort to respond to emergencies ebbs and flows with each day or week, the emergency management phases of preparedness, recovery, and mitigation require constant attention.

This year, we call on emergency managers and elected officials to take advantage of the time we have to make our state stronger, to increase our level of preparedness, to identify mitigation opportunities, to create protective ordinances and laws and to engage the whole community in these efforts.

Mother Nature has given us a small window of opportunity to do these things, so we are making the most of it.

Sincerely,

Kris J. Hamlet Director, DEM



Executive Leadership

Administration

Kris Hamlet, Director Judy Watanabe, Deputy Director Jona Whitesides, Preparedness Bureau Chief Bob Carey, Response and Recovery Bureau Chief Joe Dougherty, Public Information Officer Amisha Lester, Special Projects Coordinator Susan Thomas, Strategic Planner *Merri Coleman, Executive Assistant*

Operations Section Sheila Curtis, Section Manager John Crofts, Planner Angela Kula, Planner Josh Groeneveld, GIS Planner Cindy Cheng, GIS Intern Bob Craven, Communications Support

> Mitigation & Recovery Section Brad Bartholomew, Section Manager Jake Unguren, Deputy State Hazard Mitigation/Recovery Officer

Eric Martineau, Mitigation Planner Janna Wilkinson-Mayo, Mitigation Planner Kathy Holder, State Floodplain Coordinator Jamie Huff, Risk MAP Coordinator

Brandon Webb, Intern

Governor Gary R. Herbert Lieutenant Governor Spencer J. Cox Department of Public Safety Commissioner Keith D. Squires Department of Public Safety Deputy Commissioner Nannette Rolfe



Logistics Section Dave Popelmayer, Section Manager Rey Thompson, IM/Trainer Lorry Herrera, Planner Patrice Thomas, Planner Kurt Tracy, WebEOC **Be Ready Utah Section** Wade Mathews, Section Manager Maralin Hoff, Trainer Jeff Johnson, Be Ready Schools Coordinator James Ray, Citizen Corps Coordinator Ken Kraudy, Community Outreach Bryan Stinson, Community Outreach

Training & Exercise SectionKris Repp, Section Manager, ETOTed Woolley, State Training OfficerTracy Bodily, Exercise OfficerDon Cobb, Exercise OfficerKaren Madsen, Planner

Alden Orme, Trainer

Finance Section

Matt Ferguson, Section Manager Denise Spillman, Financial Analyst Anna Boynton, Financial Analyst Tanner Patterson, Financial Analyst *Samantha Falde, Financial Analyst* Judy Ainsworth, Front Desk Support Hillary Goldsmith, Intern

Utah Public-Private Partnership (UP3) Section

Matt Beaudry, Section Manager Logan Sisam, Be Ready Business Program Manager Kathy McMullin, Research Analyst Ralph Ley, DHS PSA

Community Support Section Kim Hammer, Section Manager Kimberly Giles, Northern Region 1 Tara Behunin, Wasatch Front Region 2 Jeff Gallacher, Central Utah Region 3 Scott Alvord, Southwest Utah Region 4 Mechelle Miller, Northeast Region 5 Angelia Crowther, Castle Country & Four Corners Regions 6 & 7

State Appropriated Funds



Funds from the State Disaster Recovery Restricted Account (53-2a-603) reimbursed to State Agencies and agents of the state:

> ~ \$883.24 to the Salt Lake County Incident Management Team (IMT) for their deployment to Hildale in 2015

~ \$11,580.22 technical adjustment to charge DEM employee time spent working at Hildale

~ \$379,701.33 reimbursement to the Department of Environmental Quality (DEQ) for expenses related to the 2015 Gold King Mine Spill Funding from the Legislature benefits Utah's preparedness, response, and recovery efforts by:

 \sim \$1.3 million to fund salaries, daily operations, and matching obligations of federal dollars

~ \$650K to maintain the capability of interoperable communications through Omnilink

~ \$110K to fund the position of the Statewide Interoperability Coordinator





UTAH DEPARTMENT OF PUBLIC SAFETY DIVISION OF EMERGENCY MANAGEMENT

Our Vision

To achieve a self-sustaining culture of emergency preparedness for all individuals and communities in Utah.

Our Mission

To unite the emergency management community and to coordinate efforts necessary to mitigate, prepare for, respond to and recover from emergencies, disasters and catastrophic events. Utah Division of Emergency Management 2016 Theme

SET YOUR SAILS

Directional Intentional Successful

MAKING THE MISSION HAPPEN

2016 CORE COMPETENCIES

- Discussing scenarios and resources needed
- Documenting the details in WebEOC
- Working the mission
- Understanding resources



The SERT met monthly to sharpen its skills and build partnerships. In 2016, the SERT worked through disaster scenarios and participated in various mission activities, including coordinating the emergency support functions within the EOC with over 30 hours of training.



ACTIVATIONS

Carbon County

Flooding

- Tornadoes
- Wildfire Season

ESF #11 Food & Water ESF #12 Energy ESF #13 Law Enforcement and Security ESF #14 Recovery ESF #15 Public Information ESF #16 Military Support VDCT Air Operations

Emergency Support Functions

ESF #1 Transportation ESF #2 Communications

ESF #3 Public Works

ESF #4 Firefighting ESF #5 Planning

ESF #6 Mass Care

ESF #7 Resource Support

ESF #8 Health and Medical

ESF #9 Search and Rescue

ESF #10 Hazardous Materials

244 ACTIVE PARTICIPANTS



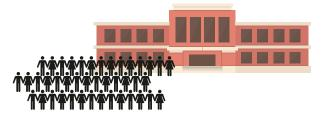


A study conducted through HB57, verifies that during a disaster FEMA could assign a disaster support mission to the United States Postal Service to carry out emergency services tasks.



HB 14 authorizes DEM to provide short-term loans to agents of the state for EMAC missions.

Legislative Highlights



SB 203 provides immunity from lawsuits for local governments and schools who are engaged in sheltering operation in good faith under direction from emergency agencies. HB 12 established a short-term, low-interest loan program to be used for disaster related costs by



Be Ready Utah's Ready Schools Coordinating Council established in 2016 has

130 + members includingrepresentatives from all41 school districts,21 charter schools,



16 parochial and private schools, and members of the State Board of Education Office, the Utah PTA, and the Utah Charter Schools Association.



On September 2, 2016 the 2nd annual Local Emergency Planning Committees (LEPCs) Conference was held in Provo, Utah. Supported and carried out by the SERC and SERC Advisory for increased collaboration of best practices of LEPCs.

Highlights

ABC

Frameworks, Plans, and Annexes updated, exercised and/or finalized in 2016:

- The Cyber Incident Response Annex
- The Utah Disaster Recovery Framework
- The Utah State Emergency Operations Plan (EOP)
- The Capitol Protection Plan

Salt Lake Valley Water and Wastewater managers requested a DHS Assessment of their systems with focus on:

- Cybersecurity
- Comprehensive mapping and characterization of systems
- Climate adaptation actions for current and future water infrastructure



DEM Management Serve on these Committees and Boards

State Emergency Response Commission (SERC) Utah Regional Coordinating Council (URCC) Governor's Public Safety Summit Committee Utah Public Information Officers Association National Emergency Management Association (NEMA) Utah Commission on Service and Volunteerism Disaster Services Sub-Committee Utah Emergency Management Administrative Council DPS Safety Committee Utah Commission on Servic e and Volunteerism State Search and Rescue Advisory Board State Urban Search and Rescue Advisory Board State Citizen Corps Council Beehive Drive

2201

FEMA Region VIII Regional Advisory Council Public Health and Hospital Preparedness Advisory Committee Emergency Management Accreditation Program (EMAP) Standards Subcommittee Intermountain Center for Disaster Preparedness (ICDP) Greater Salt Lake Area - Red Cross Executive Committee EPA Region VIII Regional Response Team (RRT) Utah Seismic Safety Commission (USSC) Utah Floodplain and Stormwater Management Association (UFSMA) Utah Cyber Incident Response Working Group Utah Counterterrorism Working Group Utah Continuity of Operations Working Group Intermedix WebEOC User Advisory Board Intermedix Mapping Working Group Region VIII WebEOC Administrators Working Group

Highlights



Utah Virtual Operations Support Group (VOST) 1 activated during the funeral of Officer Cody Brotherson, a West Valley City officer who was killed in the line of duty in November. PIOs from West Jordan, Bear River Health Department, and one from California partnered with virtual support.



Utah Lake & Payson Lake Algae Blooms Mid-July to September 2016

*Utah Lake closed on 7/13/16, and reopened 7/28/2016

*7/17: DEQ advises not to use water from Utah Lake, Jordan River and related canals

*8/3: algae bloom warning for Payson Lake- no recreation or irrigation



Panguitch Tornado September 22, 2016

*F1 Tornado

*1 business and several homes damaged

*Winds up to 110 miles per hour



Washington County, Saddle Fire June 13 - July 23, 2016

*FEMA authorized an FMAG

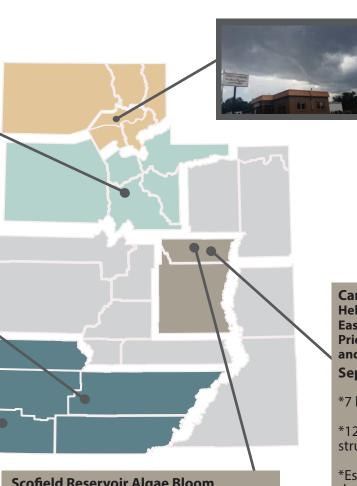
*Mandatory evacuations were issued

*2,299 acres burned

*Estimated cost to date is \$14 million



2016 Disasters



Scofield Reservoir Algae Bloom Mid-July to September 2016

*7/21: Scofield algae bloom notification to DWQ

*8/29 warning issued for people not to recreate on the water / and to fish at your own risk

*Scofield Lake closed 8/30, and reopened 9/14

Weber County Tornado September 22, 2016

*F1 Tornado

*Went through the Cities of Riverdale, Washington Terrace, and South Ogden

*3 homes destroyed, 19 homes major damage





Carbon County Flooding Helper City, Spring Glen, East Carbon/Sunnyside City, Price City, Wellington, and outlying ounty September 22-29, 2016



*7 homes with major damage

*129 homes, and 1 multi-family structure affected

*Estimated total damage is \$3,314,000



Development of a statewide PSPC advisory group comprised of local groups leadership including; Washington County, Utah County, Tooele County, Salt Lake County, Tri-County Area, Davis County, Sandy City, & Draper City

UP3 expan*sion into Utah*, Davis, Daggett, Duc*hesne & U*intah Counties

Masters of Disaster (being phased out): Kits disseminated: 131 Classrooms taught: 31 Schools involved: 7

Pillowcase Project (replacing MOD): Classrooms taught: 17 Students involved: 1853

Utah's Largest Shakeout with 1,003,682 Registered

> 711 persons received 8 Signs of Terrorism training including the Utah BLM, UDOT, Utah Public Works, Utah Trucking Association and Rocky Mountain Power

Moroccan partners attended Shakeout _

Murray School District: Horizon and Viewmont Elementary School Seismic Retrofit from the PDM Grant

- Seismically retrofitted Horizon
- and Viewmont Elementary Schools
- \$1,988,603 total project
- \$994,301.50 federal share
- All Murray schools have been seismically retrofitted

- Public Safety Summit - 450 participants - PIO Conference - 173 participants **DEM Trainings:** - ARES/RACES Conf. - 87 participants 37 Courses - CCDCs - 106 participants 1239 Participants - UFSMA - 150 participants -LEPC - 100 participants

26 departments and 61 divisions collaborated to update 21 Annexes within the State EOP

AA

Acronyms Legend: HMGP - Hazard Mitigation Grant Program 11

ARES/RACES - Ameteur Radio Emergency Service/Radio Amateur Civil Emergency Service SAR - Search and Rescue

HUD - Housing and Urban Development LEPC - Local Emergency Planning Committee UAV - Unmanned Aerial Vehicle

CCDC - City and County Directors Conference **COOP** - Continuity of Operations Plan LiDAR - Examining the Earth's Surface NDRC - National Disaster Resilience Competition UDOH - Utah Department of Health UFA - Unified Fire Authority

4 counties have begun identifying and prioritizing critical infrastructure

in their area including

41 municipalities

and 1 Tribe

215 Utah communities

participating in NFIP

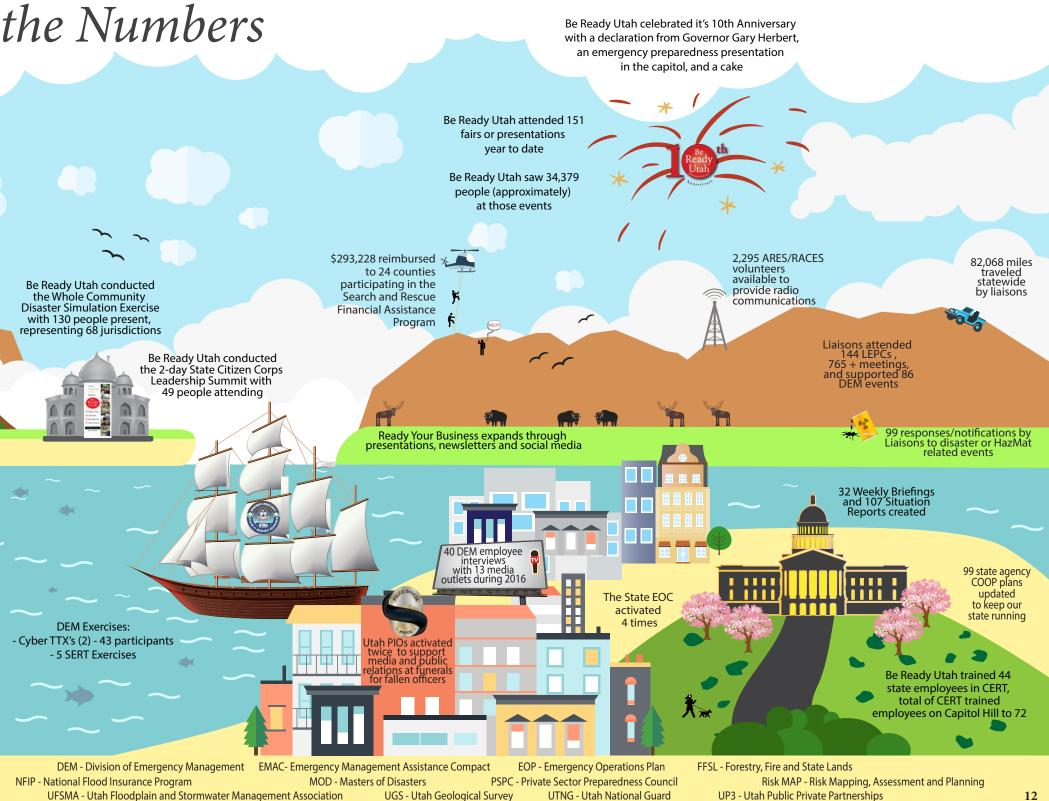
35 NFIP Community Assisted Visits 335 NFIP General Technical Assistance

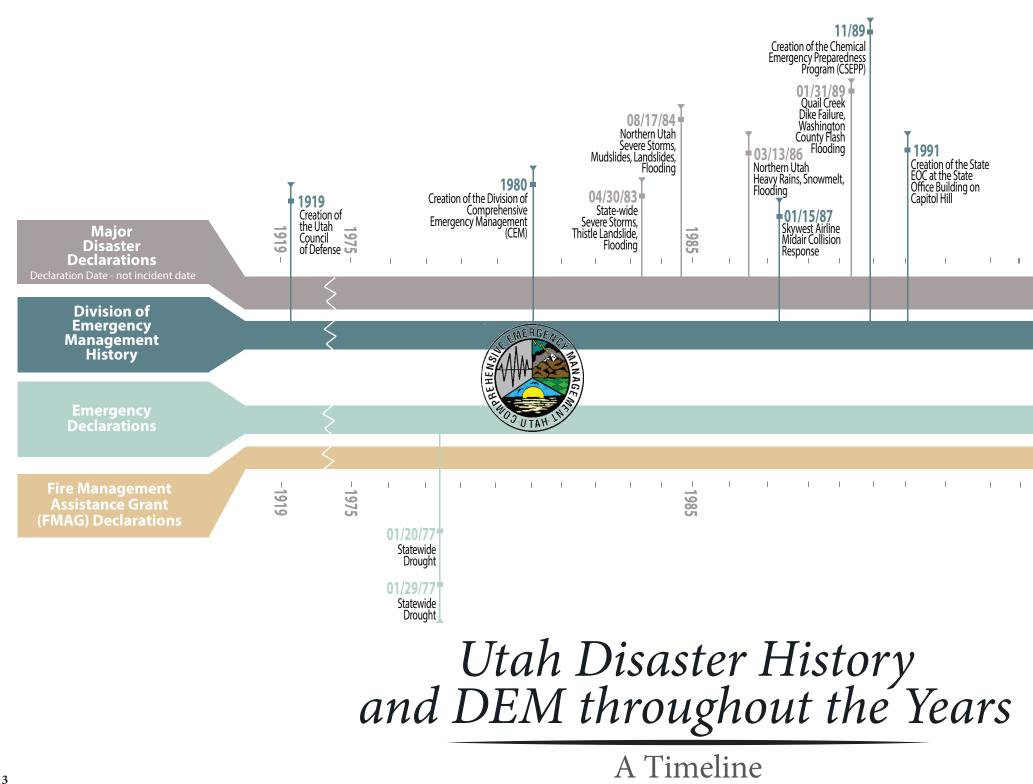
D(0)

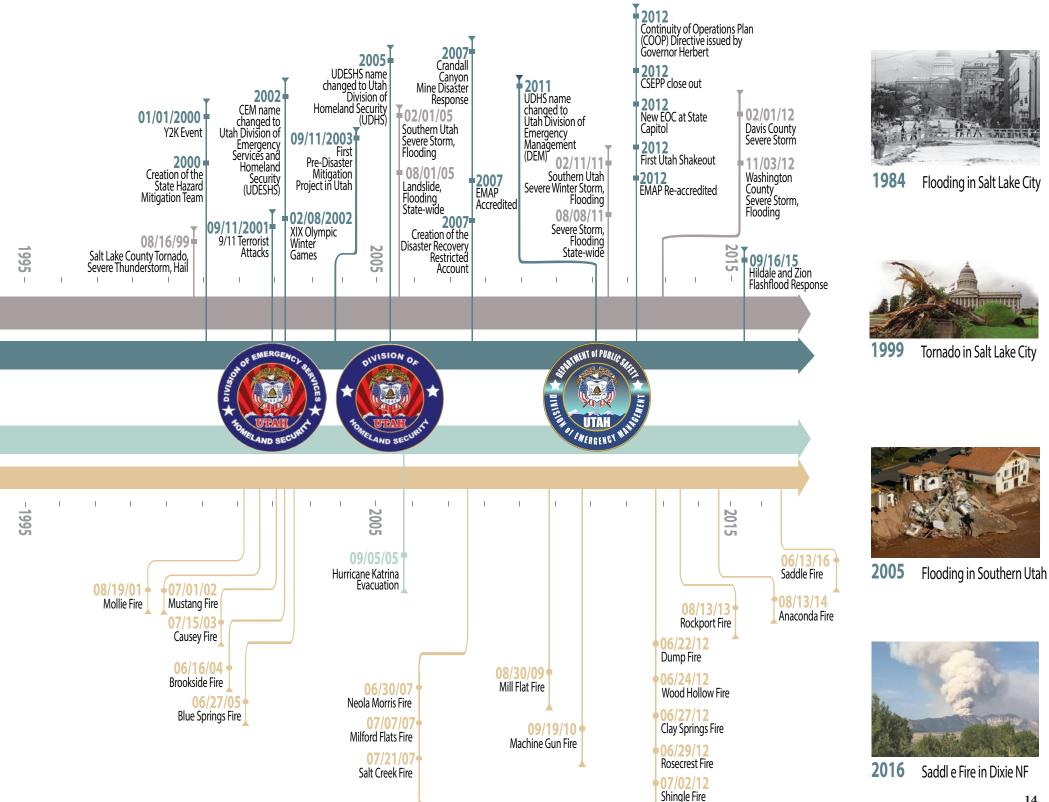
150 attended the UFSMA Conference held in St. George

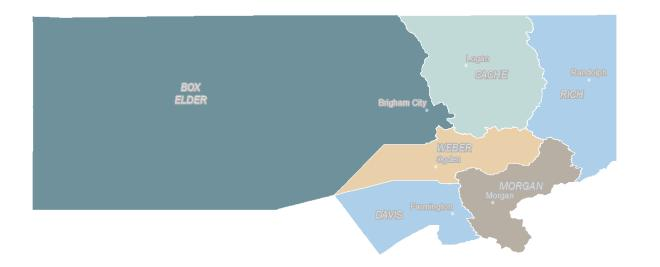
82 NFIP Community Assisted Contacts

DEM by




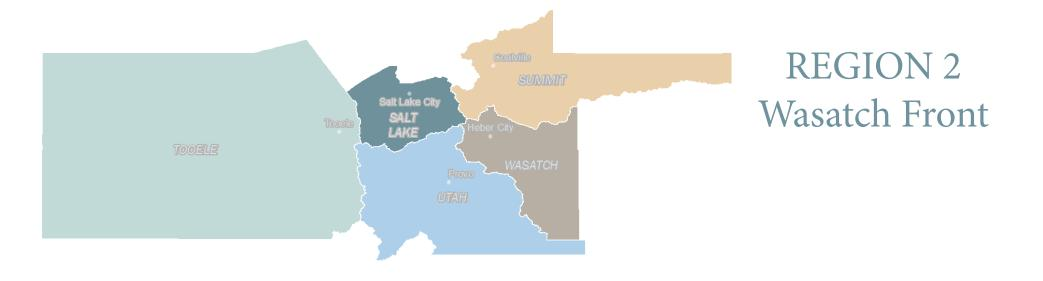


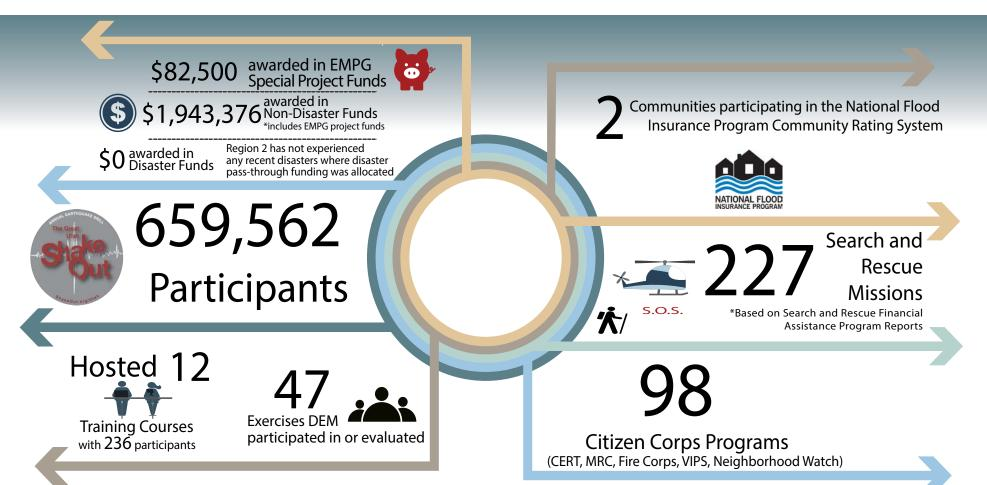


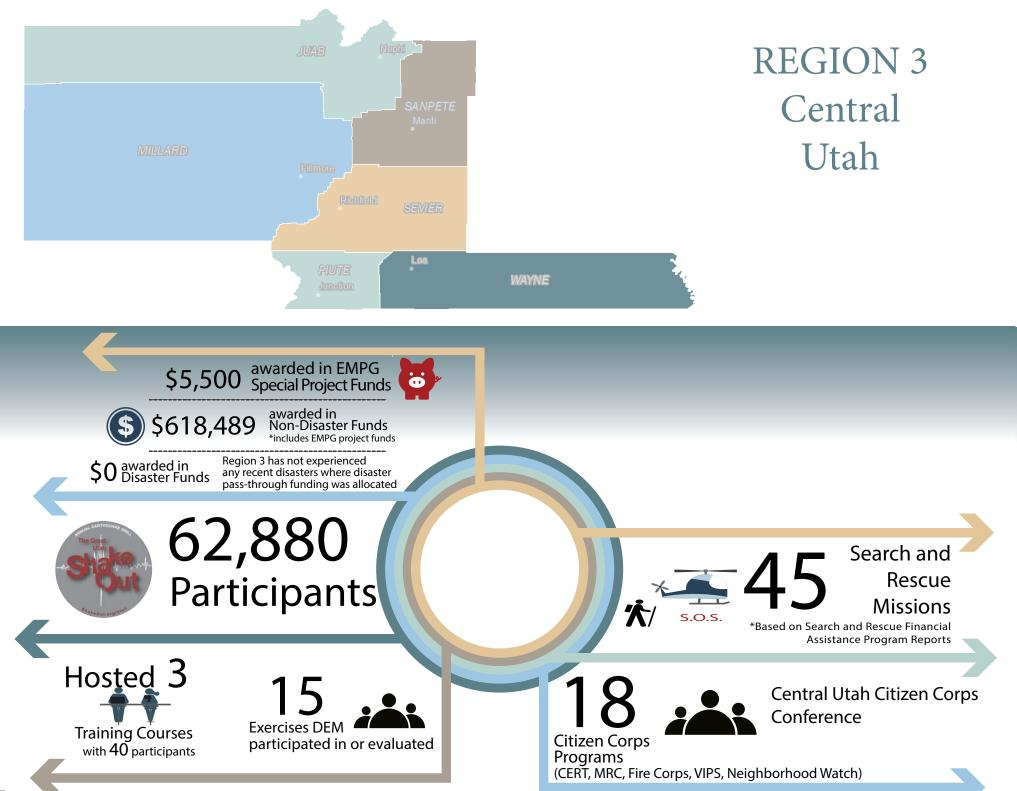


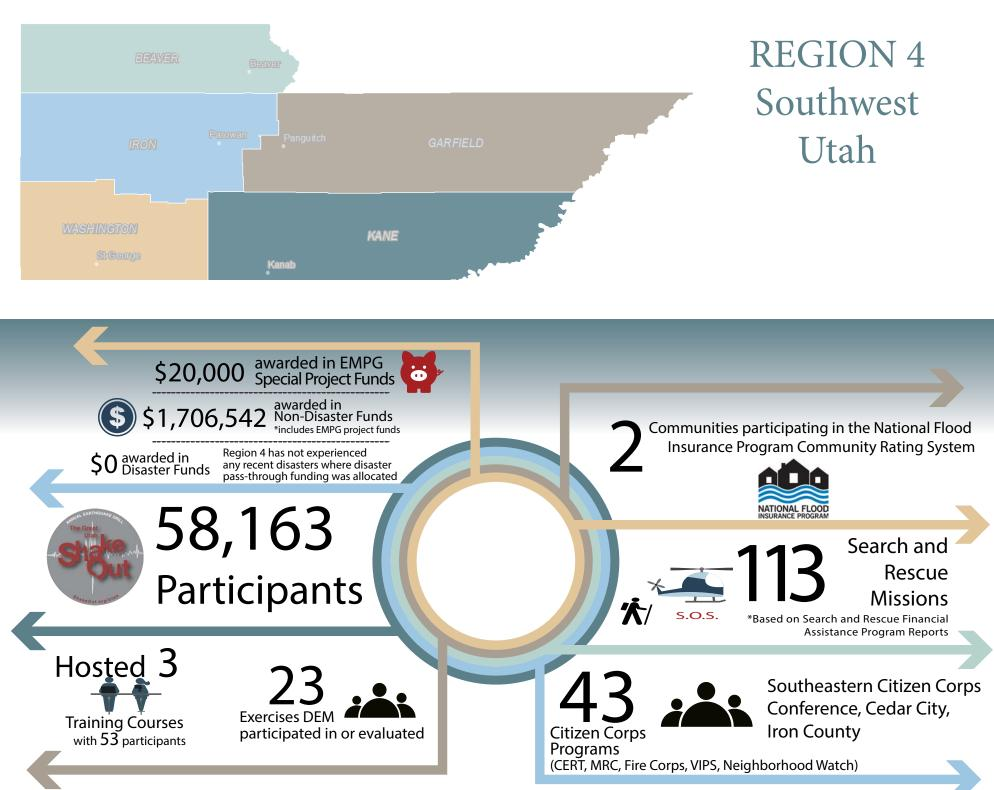
REGION 1 Northern Utah

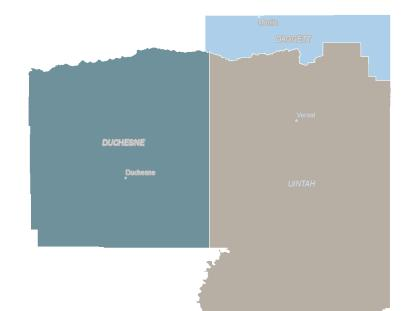







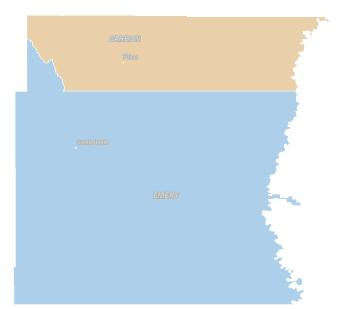




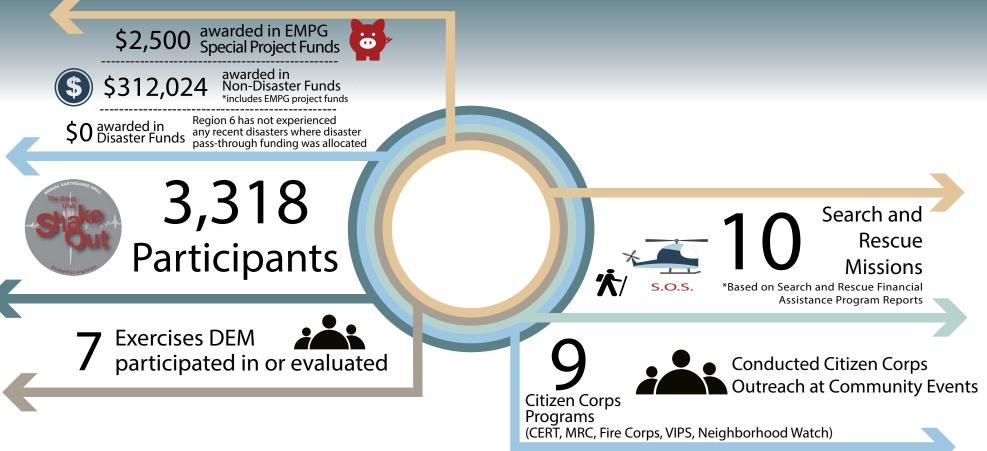


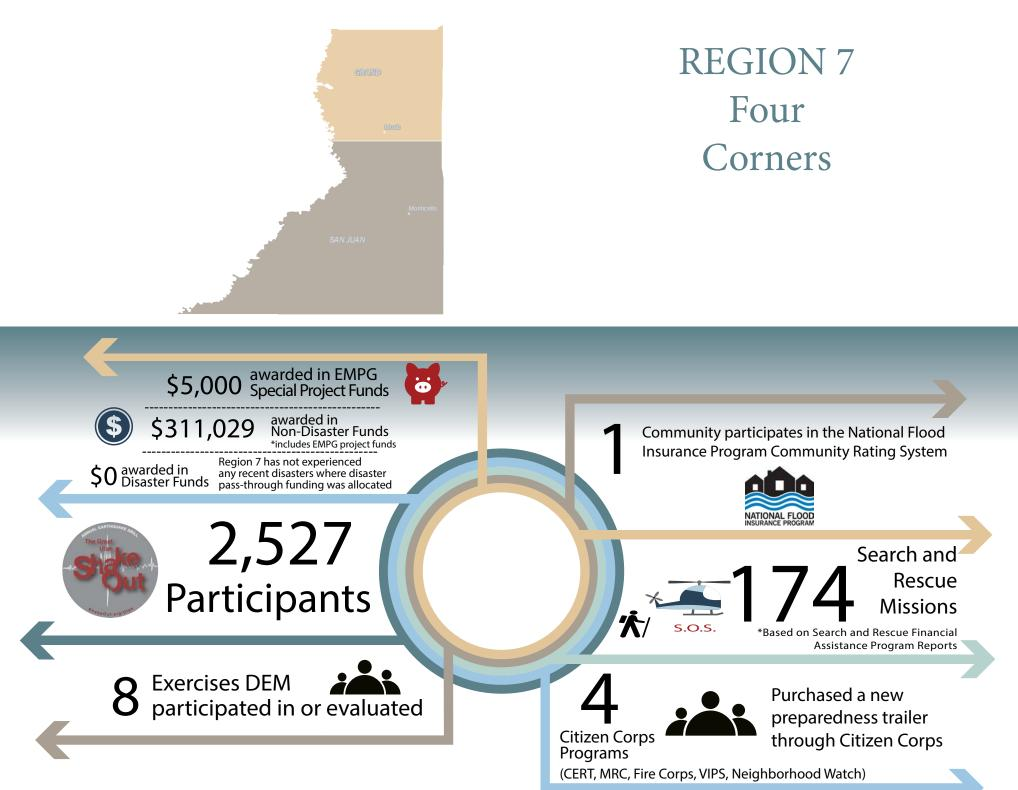
REGION 5 Northeastern






REGION 6 Castle Country







It takes the *whole* community to prepare for disasters.



Utah Department of Public Safety Division of Emergency Management 1110 State Office Building Salt Lake City, UT 84114

801-538-3400 dem.utah.gov

Follow us on:





/UtahEmergency



@UtahEmergency